Annex 1: Additional biodiversity opportunity maps

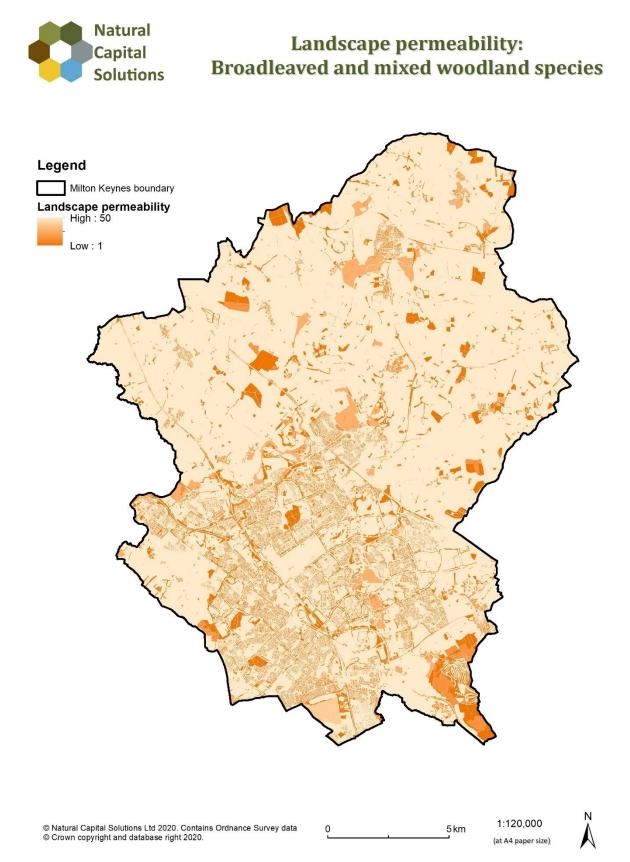


Figure A1 Landscape permeability for typical broadleaved and mixed woodland species across Milton Keynes.

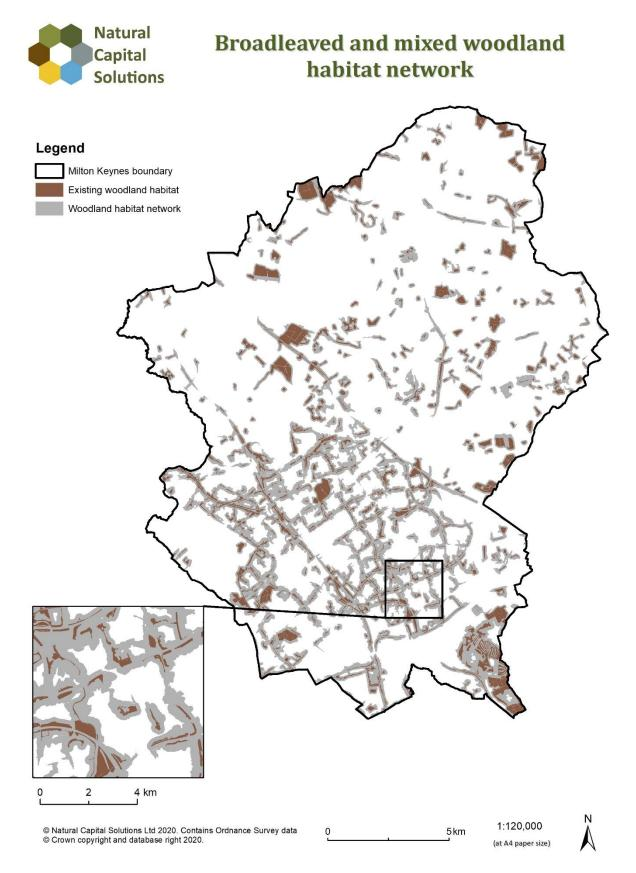


Figure A2 Habitat network for broadleaved and mixed woodlands across Milton Keynes.

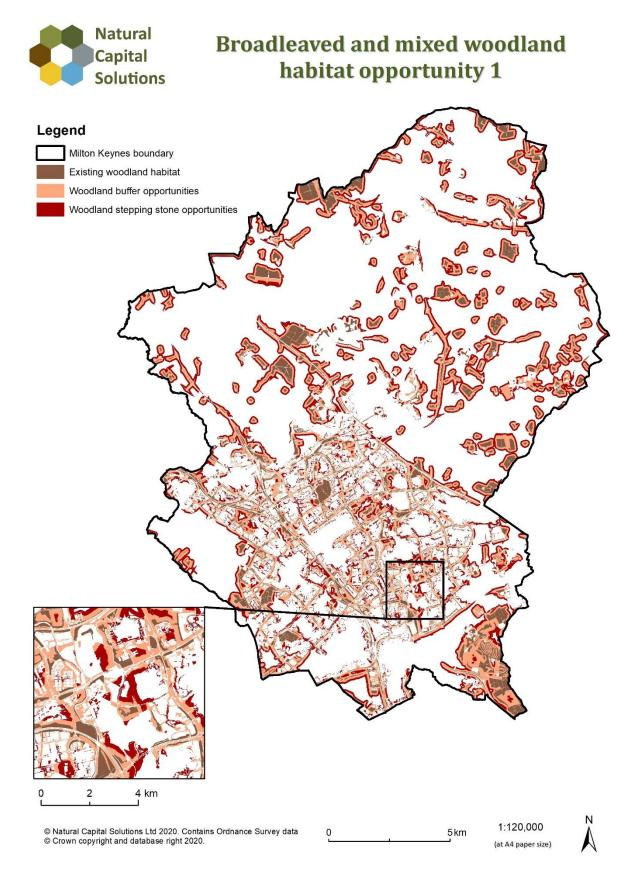


Figure A3 Buffer biodiversity opportunity areas for broadleaved and mixed woodlands across Milton Keynes.

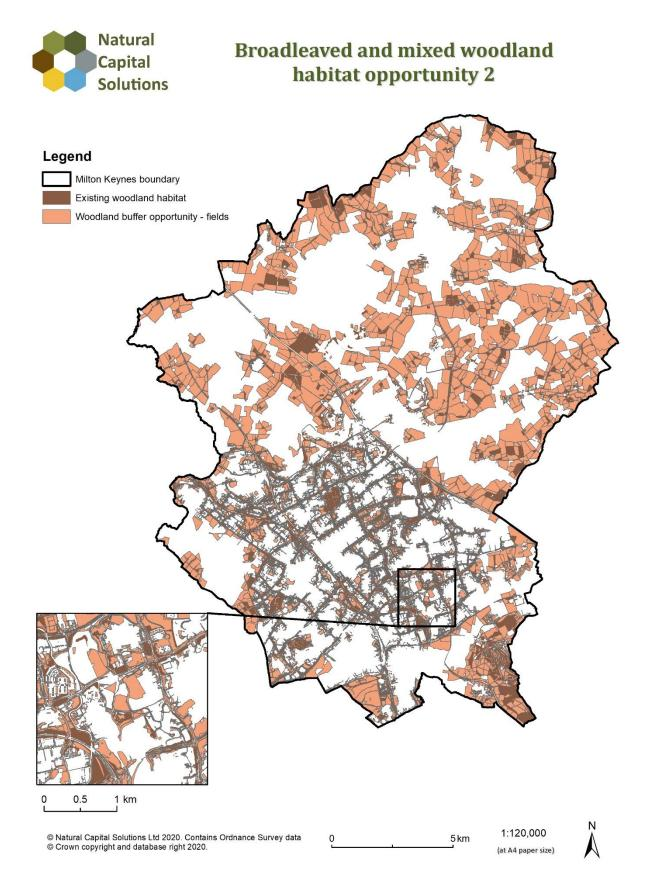


Figure A4 Field scale biodiversity opportunity areas for broadleaved and mixed woodlands across Milton Keynes.

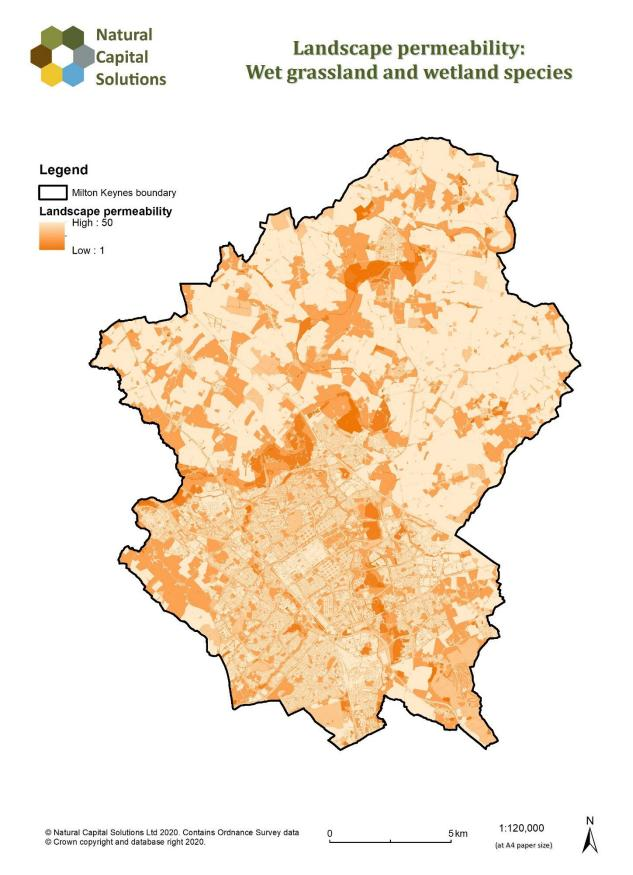


Figure A5 Landscape permeability for typical wet grassland and wetland species across Milton Keynes

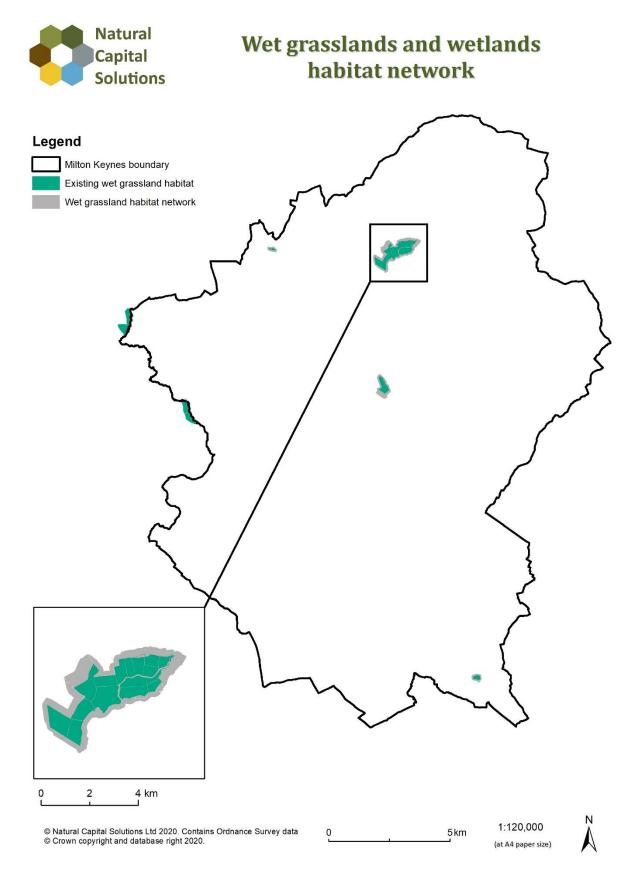


Figure A6 Habitat network for wet grassland and wetlands across Milton Keynes.

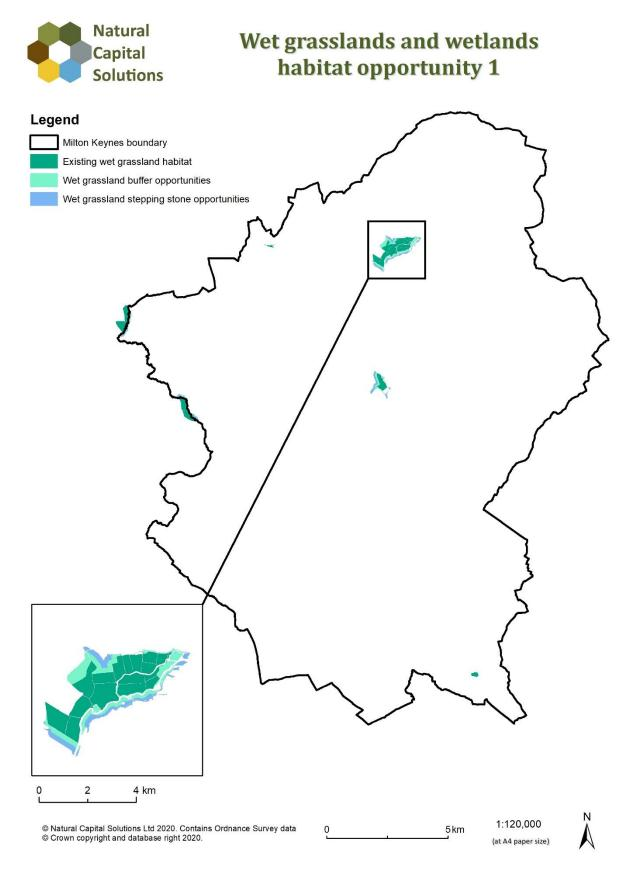


Figure A7 Buffer and stepping-stone biodiversity opportunity areas for wet grassland and wetlands across Milton Keynes.

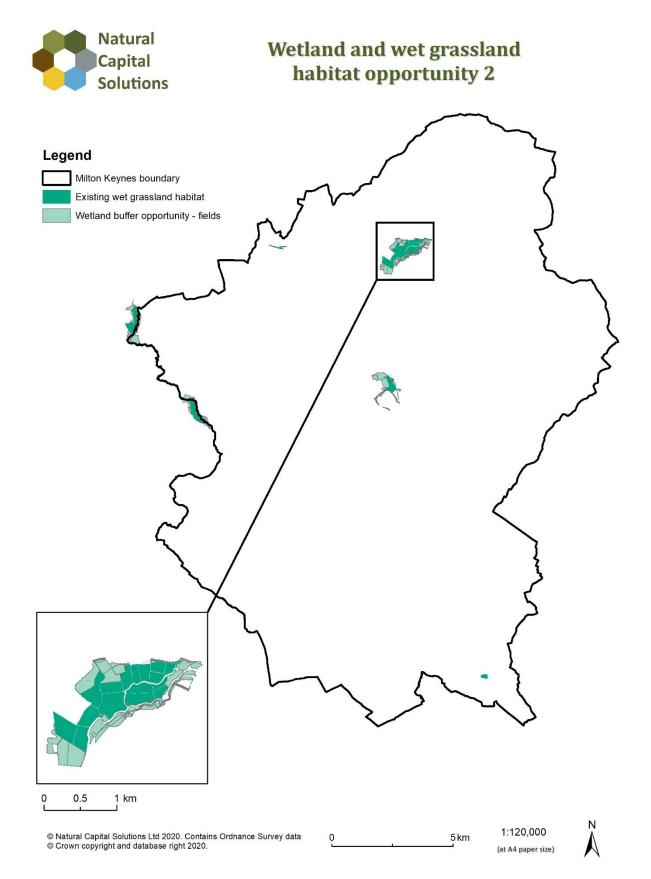


Figure A8 Field scale biodiversity opportunity areas for wet grassland and wetlands across Milton Keynes.